
Values At Bisk



Values At Risk

Presented By: Vera Lindsay/Green NWT Fire Sciences GIS Analyst



THE SF Development

PRECIPI SPARCS

System Admin

Sys-Virtual Tour

SECOND FABRES

Development Objectives

Operational

- ·What did we do in the past?
- Policy Requirements
- ·User / Decision Maker requirements

- ·User Friendly
- User Friendly
- User Friendly

Technical

- •Open Source
- ·Standards Based
- •Flexible
- Expandable
- Interoperability
- Admin tools not requiring programing

SPARCS SPATIAL

PRECIPITATION



Developed By:















FMD Fire Sciences
Franco Nogarin
Vera Lindsay



System Administration

- Role based access
- Regional security
- Built in reporting
- Easy to customize
- •PHP scripts make almost anything possible
- User activity tracing/Versioning



Values At Risk . . . A SPARCS sub-system



Values At Risk Documentation View Edit Outline Devel

Submitted by **root** on Wed, 2009/04/29 - 13:41 Posted in SPARCS

The Values At Risk subsystem (VARs) will provide a management interface for Creating and Maintaining VAR

up

Records for each VAR in ea Spatial Display and Policy is (Democratic), keyword bas

New users

- VAR Creation Guide
- Autoloaded Data
- How to download VAR filed forms
- VAR Collection Filed Guide
- VAR Images
- VAR Reports
- Map Based Reports
- VAR Searches
- Archiving a VAR
- VAR GIS Extract

< Rosters

VAR Filed Verification Notes

Training

VARs ▼ Rosters ▼ He

Downloadable Forms

Map Based Reports ▶

VAR Trainee Quiz

VAR Documentation

Staff Orientation

Add child page Printer-friendly version Add new comment PDF version

Certification



Downloadable VAR Forms

The following forms are available for download:

Attachment

Values at Risk Form in PDF Format

Values at Risk Form and Hazzard Assesment Form in PDF Format

Values At Risk Field Guide in PDF Format

Values at Risk Form for the Public in PDF Format





First Name:

Phone Number: () ____ - _____ E-Mail Address: _____

values at Kisk Form	Date: DayM	onth:Year:
Collected By: First name:	Last na	me:
Collection Method:		First hand knowledge

One stop shop

Comprehensive Verification Strategy

Regional Planing

GNWT ENR FAID HO FS	Collection Method: Field Verificat	ion First-hand knowledge					
hort Descriptive Name (What is it?):							
Geographic Location: L Description of Location:	atitude:Longitude:						
<u>Human Life:</u>	Display Category:	Region:					
Occupied Unoccupied Coccupancy Unknown Non-Habitable	Infrastructure (Non-Habitable Structure Habitable Structure Private Habitable Structure Non-Private Cultural Resource	Inuvik Cathologia httu Var images: North Slave Dehcho					
Is there hazardous mate	rial at this site? If YES check this box:	South Slave					

Downloadable VAR Forms

The following forms are available for download:

Attachment

Values at Risk Form in PDF Format

Values at Risk Form and Hazzard Assesment Form in PDF Format

Values At Risk Field Guide in PDF Format

Values at Risk Form for the Public in PDF Format

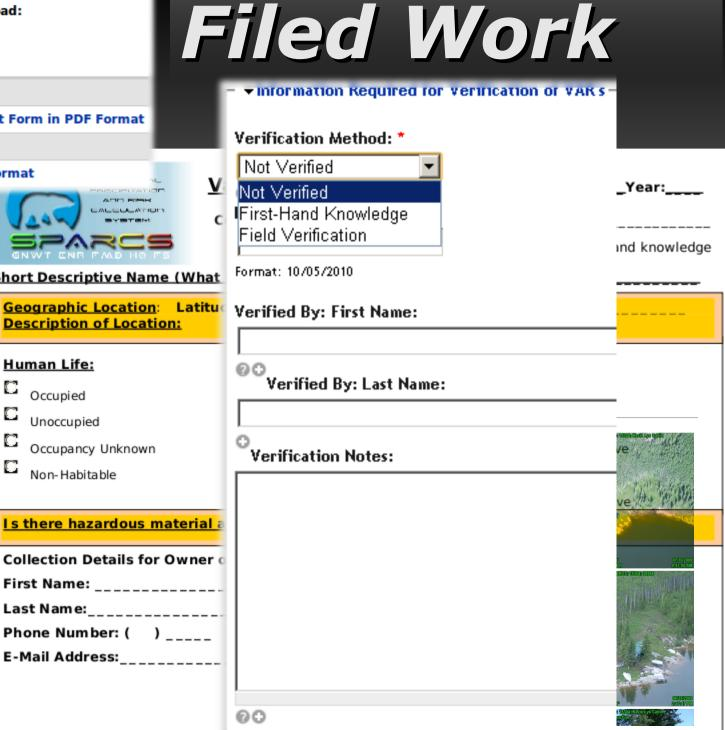
One stop shop

Comprehensive Verification Strategy

Regional Planing



Phone Number: ()



Quick accessClassification

▼ Required Information ————————————————————————————————————				
Short Descriptive Title: *				
The "Short Descriptive Title" should provide at-a-glace information				
field should act as a quick reference but still allow you to distinguish				
Category: *				
C Cultural Resource				
C Habitable Structure Non-Private				
C Habitable Structure Private				
C Infrastructure - Non-Habitable Structure				
C Natural Resource				
⊘ ⊙Human Life: *				
C Occupied				
C Unoccupied				
O Occupancy Unknown				
C Non-Habitable				
⊘ ○ Region: *				
- None -				
Hazardous Material (YES)				
②				
Keywords (comma separated): *				
00				

[15304] Kevin Lys/Cameron Phillips Hunting & Fishing Cabin on Long Lake

View Edit Outline Revisions Devel

0

Submitted by Dallas Phillips on Thu, 2009/05/21 - 14:28

Posted in South Slave Habitable Structure Private 075D03 fishing hunting Long Lake cabin



Quick access

- Classification
- Owner Information

▼ Required Information

Information required for the creation of a new VAR node.

Short Descriptive Title:

Kevin Lys/Cameron Phillips Hunting & Fishing Cabin on Long Lake

Category: Habitable Structure Private

Human Life: Unoccupied Region: South Slave Hazardous Material: No

Keywords (comma separated): hunting

fishing cabin Long Lake 075D03

→ Information Required for Verification of VAR's-

Collection details pertaining to validation of the VAR in the field.

Verification Method: First-Hand Knowledge Date of Verification: Thu, 2009/05/21 Verified By: First Name: Dallas Verified By: Last Name: Phillips

Verification Notes: I know this VAR from first-hand knowledge, as I also use this cabin once in a while in the winter months

(field verified as well).

Contact Details-

Fields for identification of contact person.

First Name: Kevin Last Name: Lys

Phone Number: 8678724357

Address: #13 Ptarmigan St. Box 1195 Fort Smith, NT X0E 0P0

Contact Notes: You can also contact Cameron Phillips as he helped build this cabin is co-owner. Cam can be contacted at

8678722121 (days) and 8678724721 (evenings).

Proponent generally stores small amounts of fuel at site for personal use. Usually a couple jerry cans or very rarely the odd drum or two. Originally this VAR was listed as "Occupied" however it's mostly used in the winter months. This site only occupied/visited maybe 3 or 4 times during the summer.

FOAM# SM-5015

Operational Status: Active - VAR records which are NOT archived

Approved: Approved Archive Admin:

active

[15304] Kevin Lys/Cameron Phillips Hunting & Fishing Cabin on Long Lake

/iew Edit Outline Revisions Devel

l٥

Submitted by Dallas Phillips on Thu, 2009/05/21 - 14:28

Posted in South Slave Habitable Structure Private 075D03 fishing hunting Long Lake cabin



Quick access

- •Classification
- Owner Information
- Approval

▼ Required Information

Information required for the creation of a new VAR node.

Short Descriptive Title:

Kevin Lys/Cameron Phillips Hunting & Fishing Cabin on Long Lake

Category: Habitable Structure Private

Human Life: Unoccupied Region: South Slave Hazardous Material: No

Keywords (comma separated): hunting

fishing cabin Long Lake 075D03

→ Information Required for Verification of VAR's-

Collection details pertaining to validation of the VAR in the field.

Verification Method: First-Hand Knowledge Date of Verification: Thu, 2009/05/21 Verified By: First Name: Dallas Verified By: Last Name: Phillips

Verification Notes: I know this VAR from first-hand knowledge, as I also use this cabin once in a while in the winter months

(field verified as well).

Contact Details

Fields for identification of contact person.

First Name: Kevin Last Name: Lys

Phone Number: 8678724357

Address: #13 Ptarmigan St. Box 1195 Fort Smith, NT X0E 0P0

Contact Notes: You can also contact Cameron Phillips as he helped build this cabin is co-owner. Cam can be contacted at

8678722121 (days) and 8678724721 (evenings).

Proponent generally stores small amounts of fuel at site for personal use. Usually a couple jerry cans or very rarely the odd drum or two. Originally this VAR was listed as "Occupied" however it's mostly used in the winter months. This site only occupied/visited maybe 3 or 4 times during the summer.

FOAM# SM-5015

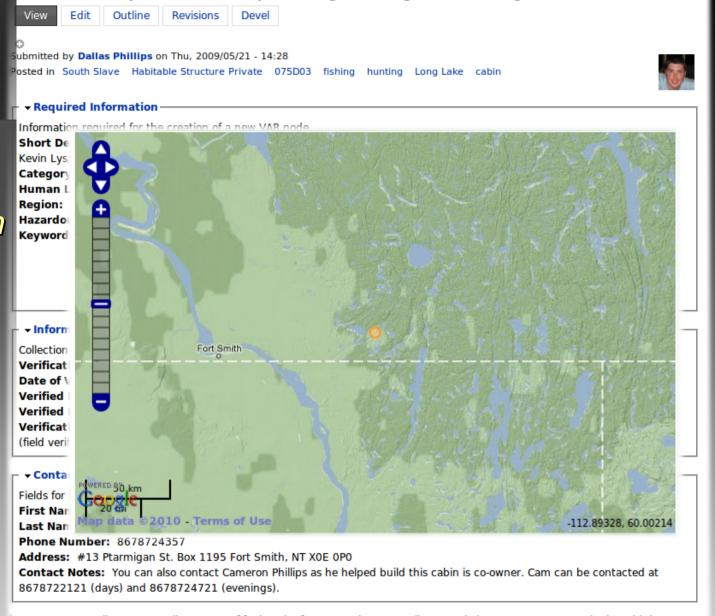
Operational Status: Active - VAR records which are NOT archived

Approved: Approved Archive Admin:

active

Photo

- Quick access
- Classification
- Owner Information
- Approval
- •Map View



15304] Kevin Lys/Cameron Phillips Hunting & Fishing Cabin on Long Lake

Proponent generally stores small amounts of fuel at site for personal use. Usually a couple jerry cans or very rarely the odd drum or two. Originally this VAR was listed as "Occupied" however it's mostly used in the winter months. This site only occupied/visited maybe 3 or 4 times during the summer.

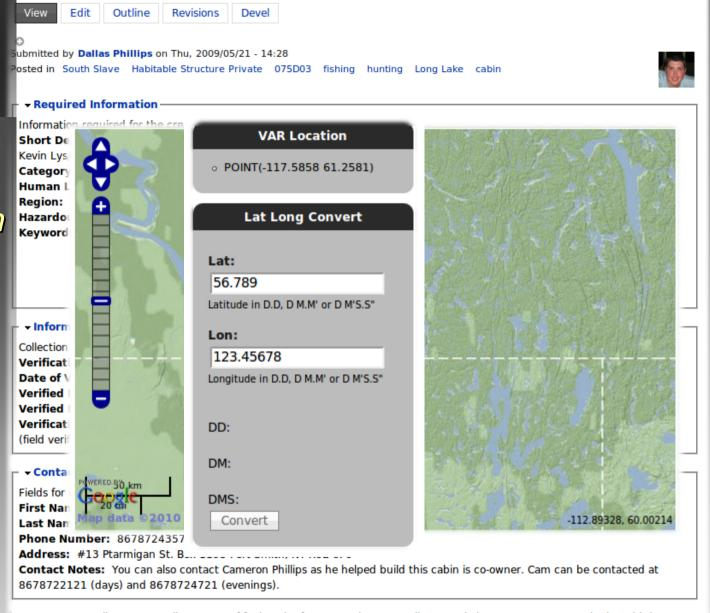
FOAM# SM-5015

Operational Status: Active - VAR records which are NOT archived

Approved: Approved Archive Admin:

active

- Quick access
- •Classification
- Owner Information
- •Approval
- •Map View



15304] Kevin Lys/Cameron Phillips Hunting & Fishing Cabin on Long Lake

Proponent generally stores small amounts of fuel at site for personal use. Usually a couple jerry cans or very rarely the odd drum or two. Originally this VAR was listed as "Occupied" however it's mostly used in the winter months. This site only occupied/visited maybe 3 or 4 times during the summer.

FOAM# SM-5015

Operational Status: Active - VAR records which are NOT archived

Approved: Approved Archive Admin:

active

- Quick access
- Classification
- •Owner Information
- Approval
- •Map View

15304] Kevin Lys/Cameron Phillips Hunting & Fishing Cabin on Long Lake

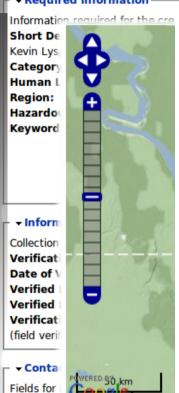
Outline Revisions Devel

ubmitted by Dallas Phillips on Thu, 2009/05/21 - 14:28

osted in South Slave Habitable Structure Private 075D03 fishing hunting Long Lake cabin



→ Required Information



o POINT(-119.8007 61.2959)

Lat Long Convert

VAR Location

Lat:

56.789

Latitude in D.D, D M.M' or D M'S.S"

Lon:

123.45678

OLongitude in D.D, D M.M' or D M'S.S"

DD:

wkt: POINT(-123.45678

56.789) Lat: 56.789 Lon: 123.45678

DM:

Lat: 56 47.34' Lon: 123 27.4068'

DMS:

Lat: 56 47' 20.4" Lon: 123 27' 24.408"

Convert

is cabin is co-owner. Cam can be contacted at

y a couple jerry cans or very rarely the odd drum or e winter months. This site only occupied/visited

-112.89328, 60,00214

Proponent generally stores small a two. Originally this VAR was listed maybe 3 or 4 times during the su

Phone Number: 8678724357

Address: #13 Ptarmigan St. B Contact Notes: You can also c

8678722121 (days) and 86787.

FOAM# SM-5015

First Nan

Last Nan

Operational Status: Active - VA

Approved: Approved Archive Admin: active

- Quick access
- Classification
- Owner Information
- Approval
- •Map View
- Photos



8678722121 (days) and 867872473

Proponent generally stores small amou two. Originally this VAR was listed as " maybe 3 or 4 times during the summe

FOAM# SM-5015

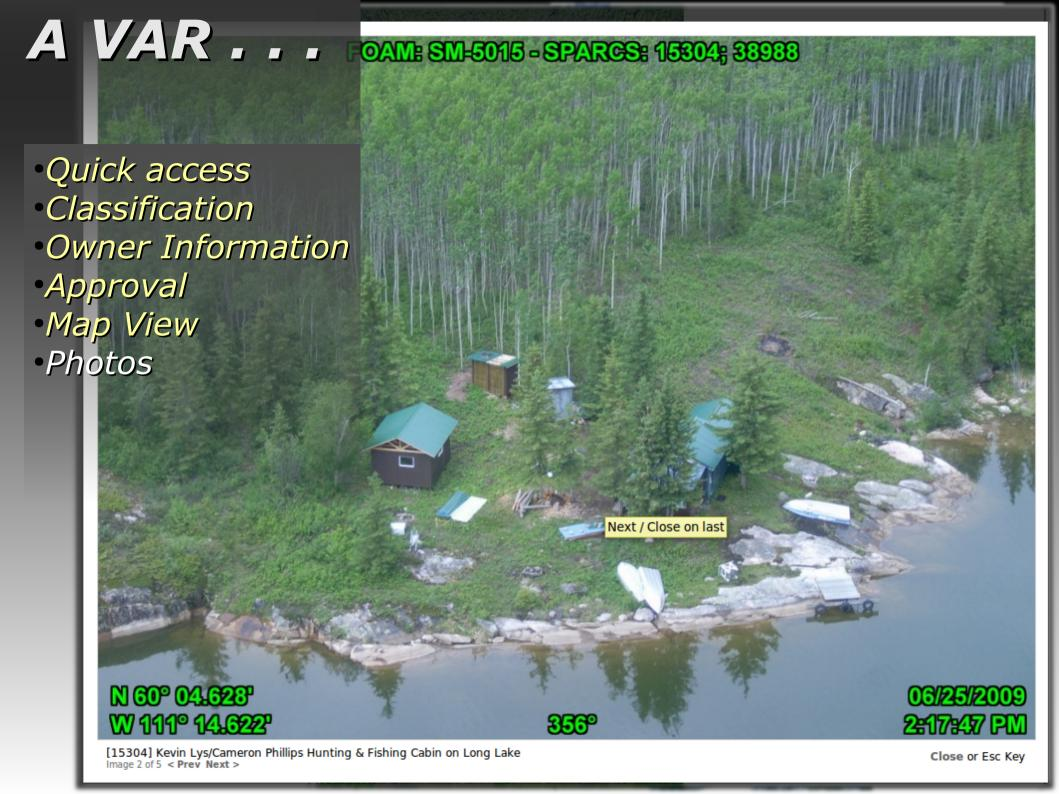
Operational Status: Active - VAR re

Approved: Approved Archive Admin: active

- - Photos

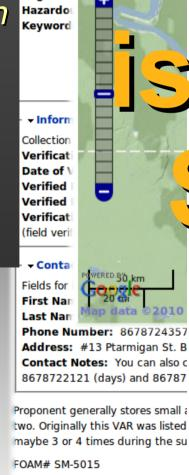


um or



Cas ii C

- Owner Information
- Approval
- •Map View
- •Photos



Operational Status: Active - V/

Approved: Approved Archive Admin:

active - - Photos

15304] Kevin Lys/Camero

Outline Revisio ubmitted by **Dallas Phillips** on Thu, 20 osted in South Slave Habitable Struct - Required Information Information_requi **VAR Location** o POINT(-119.8007 61.2959) Region: **Lat Long Convert** Lat: 56.789 Latitude in D.D, D M.M' or D M'S.S" Lon: 123,45679 wkt: POINT(-123.45678 56.789) Lat: 56.789 Lon: 123.45678 DM: Phone Number: 8678724357 Lat: 56 47.34' Address: #13 Ptarmigan St. B Contact Notes: You can also c Lon: 123 27.4068' 8678722121 (days) and 86787 DMS: Proponent generally stores small a Lat: 56 47' 20.4"

Lon: 123 27' 24.408"

Convert

Var Images:

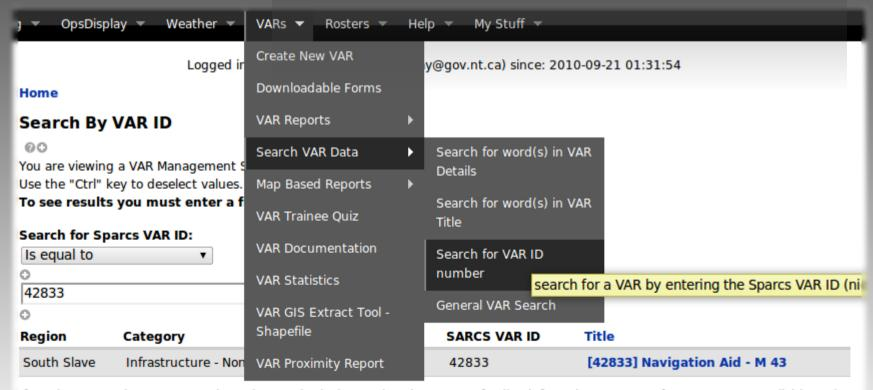
um or

[15304] Kevin Lys/Cameron Phi

k Fishing Cabin on Long Lake

Searching

- Key words
- VAR ID number
- Owner
- Region
- ... any other filed in Var Record

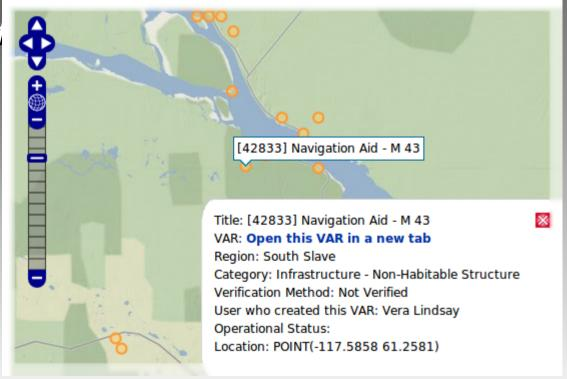


If you have questions or suggestions please submit them using the SPARCS feedback form, bug report or feature request available under the Help menu.

Searching by Map . . .

- •Zoom and Pan
- Hover pop ups
- At a glance data summary

Click-once access to record



GIS Extrac

Download shape file

VAR GIS Extract Tool - ESRI Shapefile Format

Initializing... Done (postgis major version: 1).

Initializing... ERROR: Cannot determine geometry type (empty table).

Download Zipped Shapefile for fs region

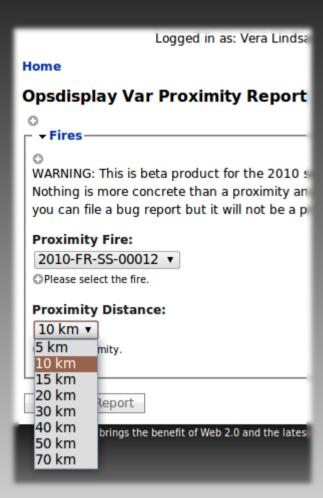
Download Zipped Shapefile for wb region

Output for wb

- is a snapshot of the data, once downloaded updates in SPARCS are NOT reflected. Keeping the VAR shape file current is YOUR responsibility
- 2. SPARCS continues to be the data authority for all VAR data. Data MUST be updated in SPARCS. Updates to the shape file will not be reflected in SPARCS, can not be utilized by SPARCS, and are not considered to be valid VAR entries.
- 3. The intended purpose for this data extract is to facilitate field work such as GPS data uploads. Please continue to use the WMS service where possible. If you have lost your WMS service layer file please submit a fmdhelpdesk ticket by sending an email to: fmdhelpdesk@gov.nt.ca
- 4. This function is provided to facilitate immediate field work. It is NOT a permanent solution, the SPARCS team will be developing better tools in the near future. Comments, questions or issues regarding this tool should be submitted using the SPARCS bug reporting and feature request tools.

Your Account allows extract from any region, Preparing all regions.... Tuesday 21st of September 2010 01:36:23 PM Output for ev Initializing... Done (postgis major version: 1). Download Zipped Shapefile for ev region Output for vq Initializing... Done (postgis major version: 1). Download Zipped Shapefile for vq region Output for zf Initializing... Done (postgis major version: 1). Download Zipped Shapefile for zf region Output for sm Initializing... Done (postgis major version: 1). Download Zipped Shapefile for sm region Output for fs

Proximity Reports



Proximity Report - Values within ~10 Proximity Report - Values within ~10 Kilom Proximity Report - Values wi



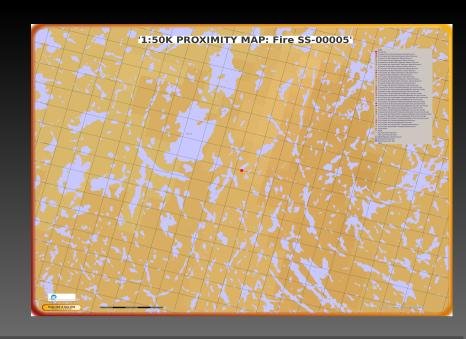
ID Code	VAR Desc.	Latitude dd.d	Longitude dd.d	Link to VAR Record
38993	HYDRO DEVELOP. O.I.C. at TALTSON R. & NONACHO LK	60.4166666667	-111.35	Link to VAR
38996	HUNT/FISH CABIN L. APPL. at TRUDEL LAKE	60.355	- 111.313333333	<u>Link to</u> <u>VAR</u>
41243	Twin Gorges Hydro Dam	60.4166	-111.3666	Link to VAR
42674	M. Siurko & Craig Walsh Cabin on Trudel Lake	60.3547166667	-111.3143	Link to VAR
43111	Louis Beaulieu tentframe	60.4236	-111.308	Link to VAR
43155	trad. use cabin lease at lynn lake	60.330555556	- 111.27222222	Link to VAR

Back to SPARCS | Another Proximity Report

Accuracy versus decimal places

decimal places	degrees	distance
0	1.0	111 km
1	0.1	11.1 km
2	0.01	1.11 km
3	0.001	111 m
4	0.0001	11.1 m
5	0.00001	1.11 m
6	0.000001	0.111 m
7	0.000001	1.11 cm
8	0.0000001	1.11 mm

Feeds Other Systems





- •Ops Display
- Automated Mapping
- •EMBER (Financial Management system)

Values At Risk

Many thanks to all Open Source communities which make this project possible

Future Directions

- Public
- ·Lines and Polygons
- VARs Expire

ALID RISK

SYSTEM

STEAR FABRES

Values At Bisk

Many thanks to all Open Source communities which make this project possible



Values At Bisk

Many thanks to all Open Source communities which make this project possible

Thank you

This presentation was created using:

Open Office
GIMP
Inkscape

Free and Open Source Software